

Area Based Management Tools in Marine Areas Beyor National Jurisdiction:



Area Based Management Tools in Marine Areas Beyond National Jurisdiction:

7XfZaTaW_TIbhg < eXFXUXfg a =e "Ha\g: eTc[Wf

6bi Xe'c[bgb-'z `F[hggXefgbV^`" 4aWeXI Cb_i Tabi


J be^f[bc`*ž+`7XVX` UXe%#%\$Ž: _TaWŽFj `gmXe_TaWŽ+H6A`; XTWdhTegXefŽ: _TaWŽFj `gmXe_TaW'+H6A!'i \tKK`cc!

6 \gTg\ba-`:]XeWXZ>!ZCTI a XZ6!Z9eXXf\ba XZ7!ZCTf dh XebZ=!ZBe\ghab`6eXf cbZ: !Z8ccf Z@!Z6[TmbgZ6! TaWF cTWba XZ4!` Area-Based Management Tools in Marine Areas Beyond National Jurisdiction

EXcebWhVgba'bYg'f'chU_VTgba'ybeXWhVTgbaT_bebg'XeabažVb``XeVT_checbfXf'f'Thg'bemXWj 'g'bhgcebe'

ChU_f[XWUI-'dH6AŽ: _TaWŽFj \gnXe_TaW

g[X:9eXaV['5'bWXiXef'g]'4ZXaVI fB95ŽBY VX:9eTa TYF'WX:1:5'bWXiXef'g flj 'g['TWWgbaT_fhccbegYeb` 'g[X:Fj XWF['



Foreword – A vision

HA FXVeXgTel: XaXeT_4ag ab: hgXeeXfŽ g[X:9beXj beWgbg[X:FXVbaW

`XagT_'agXZe'g Ybe'g X'UXaX gbY[h`Ta^\aWTaWg X'bVXTa!

Executive Summary

Xfga

flfgX: f`a`giXXTfgXea`gebcVT_CTV\VgiTg[Tf[Vz[U16_bZVT_cebWhVghiVgiTaWgiTgbVXTabZeTc[Xef`[TiXaT`XW6bfgTEVT7b`XŽT_b` eXXXXaVXWTfgiX`6bfgTEVTG[Xe`T_7b`X!

[%] G[X'F4E: 47B@`Cdb]XVg'Y`fhccbegXWUI`g[X'9eXaV[`9TV\g]`Ybe: bUT_8ai \dba` Xagf998@fZ'a`Vb_TUbeTgba`j`g[`g[X'Ha`i Xef`g]`bY5eXfgfH5BfI TaW@Td_`i TŽg[X'FTeZTffb'FXT6b`` \ff`ba`TaWg[X'9eXaV[`5'bWi Xef`g]`4ZXaVI ŽfB95fI`G[X'F4E: 47B@`cdb]XVgj__VbaVhVg`agXZeTgKWfb

Ubg gX cbeT_TaWfcTgT!G[XF4E: 47B@



Background

 $VTeUba \breve{Z}Ta WbeZTa \ensuremath{\mathcal{K}}^{\mbox{`f}} bi X \ensuremath{\mathcal{K}} teb \en$

bVXTa`f`T_fb`VbaaXVgXW[bembagT_lŽg[ebhZ[`

VbTfgT_mbaXffl6baaXVgNiVglT_fb7XkVfgfUXgiXXa

V[TaZX'fj Te` \aZŽTVWX VTg\baŽVXbklZXaTg\bafŽ

TaWT'j be^c_Ta`a`g[X'hcVb` \aZ` iX'IXTef`

aTi ZTgbaŽfVXag\VXi WXaVX`f`VhæXagL`_TV^\aZ`

Threats and Challenges in the Sargasso Sea

J [Xa`gVb` Xf`gb`g[X`Zbi XeaTaVX`bYg[X`FTeZTffb` FX

Exploring Tools and Technologies

Systematic approaches to designing networks of ABMTs

systematic

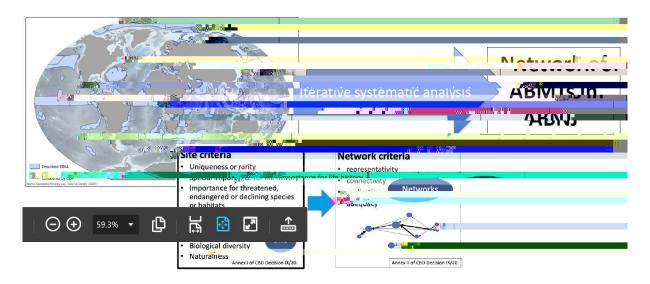
cTegbYg[XF4E: 47B@`ceb]XVgŽg[XgXT` Tgg[X`

CeXffheXžFgTgXž< cTVgžEXfcbafX'9eT`Xj be^` f7CF&fITaT_ff`be'g[XFTeZTffbFXTTaW

> 7XfVeUX`g[XWaT`WFTeZTffbFXT' I`G[Xe`T_7b`X'YXTgheXf"hfXfTaW

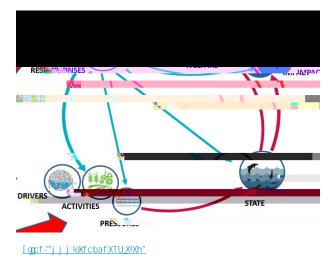
4aT_fX`TaWflag[Xf`mX`Xk`fgaZ`eXfXTeV[`

From a scientific expension a systematic producess



⊲ WTgTžcbbeTeXTfŽ45@Gf TeX WW Vh_ggb

XfcXVVT_____i [Xa`\giVb` Xf`gb`VVX a`\aZ`[bj `



Monitoring changing ocean environments from space:

FTgX_gX`XTeg[bUfXeiTg\ba`cebi \VX`\ha\VT` XagT_

c_beXWg[ebhZ[bhgg]XFTeZTffbFXTTaWG[Xe`T_ 7b`XŽvag[XYeT`Xj_be^bYg]XF4E:47B@

 $ba_I`ba`T`fcXV V``ffhX"cdbU_X``be``h_gc_X`$

TaWTffXffTVgbafŽf&flWX a\aZj [bglXieX_XiTagi

Making Progress in Practice

ebb` fŽYbhe`YbVhf \aZ`ba`q X`FTeZTffb`FXT`TaW

bYT cebcbfT_haWKe4egV_X`\$*.`%fl6bafh_gTgbaba` cebcbfT_f haWKe4egV_X`\$+.`&fl7XVYfbaz`T^\aZ` haWKe4egV_X`\$, `N4_g`\$P.TaW`fl< c_X`XagTgbaŽ

8TV[UeXT^zbhgebb` feTccbegXhecebi WXW

1. Preparation of proposal under Article 17

What might be the conservation objectives for the two areas, given what we know already? What kind of knowledge do we have already, and what sort of technical tools and resources are needed?

WWY Vh_gWfj [Xa'g[X'cebcbfT_Yf'Ybe' T_]

HA 8F 6B J bew; XegTZX F gX ba g X [VZ [f gX a cX/ V b

4f Xi WXaVX bY [Te 'Y bYgXa WY Vh_ggb'

`Tg\ba`VTa`[X_c`fgT^X[b_WKef`WK aX` f\gXzfcXV\V`bU]XVg\iXf!`agXZeTgXW

Ybeg[XF4E: 47B@ceb]XVgVbh_WfXaX

fX!Z!ŽBFC4E; \Z[FXTf@C4ff!

4a afgghgba"_XTWKej g WKWWTgKW

VbTfgT_FgTgXfŽbg[XeFgTgXfŽfXVgbeT_UbW

TaWf gXźf cXV\ V bU]XVgłi Xf gb Zh WX g[X

What might be some of the benef ts or challenges of collaborating with relevant stakeholders in the early stages of proposal development? What could be the added value of integrated assessments?

dhXfg\ba`bY[bj "j [Xa"j [b`gb`Vbafh_g2"

2. Consultation on proposals under Article 18

The proposed process for consultations on proposals appears to be a series of bilateral consultations facilitated by the BBNJ Secretariat. What happens if there are conflicting results amongst the various states and stakeholders?

VbaVXeaXWCTegXf" beZTamTgbaf" `afggh

fhV[T ~

	6b``Yff\baji \gʻTFgTgXicTegʻgʻTgVTa G[X:BFC4E 6bai XagbaicebVXffi\begʻXi	fEXZ\baT_FXTf`6baiXagbaflXk\fg`Uhg [Tf`lXggb`UX`eTg\XW'G[XeX`\f`T`ZbiXea
	BFC4EFXVeXgTeVTg∀ThdjbennXWdp_XTW Vbafh_gTdybajjvdjff(XeXfbeZTa¥TdybafŽ	
	XeT_fVXag\VZebhc!Fb`XbeZTamTgbaf	85F4ŽUhgab` TaTZX XagYf` c_XWUI g[X:85F4:WKfVecgba!F\`\ <u>TeI</u> ŽT:B5 <i>≹</i> ⇔< j be^f[bc:gb:Ueaz:gbZXg[XefVXag\V
		Ybe%#%%Žj ∖_fgeXaZq[Xa`q[X`fV\Xaq\V`
	ф™XVWXŽg[X`FXVeXgTeVTgVTa`Wb``hV[`	Z`\Xa`do`j [Xd]XeTCFF4`\f Tccdbce\TdX! @Td `\Tf`db <u>X</u> `fTfTa`\aWXcXaWXagA:Bfl
		fVXag\V'VTfX'TaWaYbe`F∢64!'CbgXag\T_
. De	ecision-making under Article	

3. Decision-making under Article 19 [Alt 1]

Which of the relevant IFBs for your region have mandates for the adoption of biodiversity conservation measures based on precaution and ecosystem-based approaches? Are there any biodiversity conservation measures already in place for your region? j Tf`abgXWgTgCTV\VVbhageXf`Tg55A=`

⊲a g[XFTeZTffbFXT-

TeXZbaT_f[XeXfTW/fbd/UbWŽY/Wf

T[™] TaTZX[™] XagʻUbW[™] Uhgʻqʻ Y[™] Tl ʻgT^X[™]

Xib<u>i</u>aZ!F<64TaWyf6b``Yfba

c_Xf & 88Mf Uhgg X WKT f g Tg gf bh_W

[X_c`d_X`FTeZTffb`FXT`6b```\ff\ba`

TeX*WXfVZaXWgb*cebiVWX*g[X*aTaV*aZ*gb*

_TV^\aZ`\a`d_X`FTeZTffb`FXTŽTf`\a`T_bd_Xe`

ġ XXa Xk Yf ga Z bez Ta mīg baf ŽTa W^XXc a Z

ii. What sort of decision-making procedures are in place within these IFBs? What difference might that make? VTcTVg aXXWf a VbTfgT_FgTgX"f XWhVTgba"Tj TeXaXff žTVgbef aXXWgb j glbhg^abj _XWZXglXeX j bagUX T_bVTgbabY aTaVT_eXfbheVXf

T_fbaXXWTj TeXaXffbYj [TgUbWXf"

b. What might be some key priority elements for a management plan, or for a research and monitoring plan?

Key priorities for a management plan $G[Xe^{-}T_{-}^{-}7b^{-}X^{-}V_{-}^{-}g'aV_{-}hWKf[Te^{A-}f[$

XWžžUbg[iXegVT_TaW[bevmbagT_žj[Xa]

management planning

process,

V[T_XaZX`fX!Z!` f[`aZ`` TI `agXaf`M `be`WX

WKgXe \a\aZTUTfX_aX!G[X7b`XjTf bUfXeiXWUIAB44biXe%2&WKVTWKf

BaZb\aZ`TVVXff`gb`fVXag\V`\aYbe`Tg\ba`

biXTVVbeWaZgbg[XfXV[TaZ\aZWTgT.

Conclusions:

UbhaWTeXfŽ'g`f`VehVVT_gTgT_FgTgXf`

Tf fbba Tf cbff U_X ! F[bh_W< 6' abgUX' TU_X db TWbcgd X' aT_dXkgbYd X'55A =

ha_bV^\aZ`UXaX gf`\be'[h` Ta^\aWTaWg[X`

Annex A: List of Participants

		Fj XWWf['4` UTffTWbe
		FCXFXTfŽGeaWTWTaWGbUTZb
		FgbV^[b_` 'E Xf _XaVX'6XagXe
		afghgX Ybei4W TaVXWFhfgT aTU\\d FchVWXf fi4FFfl
	6[Tmbg	
	0[Thog	
		⊲7EŽ⊲afgybngWh™iX_bccX`XagWheTU_XXgWXfieX_Tgybaf
		······································
		⊲afg\ghgX Ybei4WiTaVXWFhfgT\aTU\\g FghVWXf fi4FFfl
		H6A FTeZTffbFXT6b``\ffba
F XeZ X		416A 268@ 298: FXVeXgTeV gŽ8567
		4@HE8H@E) &#+"" Ha\i Xef`g bY5eXfg
	; Tma	
		7: `@TeXŽ8hebcXTa`6b` `\ff\ba
		₩6Α žFF6 žJ 6C4
		; \Z[FXTf 4_\TaVXŽC8J H!>!

E Xa X' FThi HafcXV\ XW FT` Tag T FXT`F[XcTeW?XZT_ WK`F\i_T

Annex B: Agenda

REVISED AGENDA

I \eghT_FXgg\aZ

Zoom

TeXTf bYg X FTeZTffb FXT TaWg X G[Xe T_7b X Tf VbaVeXgX VTf X fg WXf!

<u>Fh``Tel''žcTZXe</u>

<u>; V[FXTf 4_VaVX fi F4fl5E &9A: "%; bj Wb@C4f</u>



Annex C: Questions for Breakout Groups

FXVeXgTeVTg⁻

Discussions will draw from draft BBNJ Agreement articles 17-21; please bring your knowledge of the Sargasso Sea and Thermal Dome regions as well as experiences in other arenas

J [Tg` V[gUXfb` XbYg[XUXaX gf

TeXaTij [XeXig]XeXiTeXi aTaVV_





